

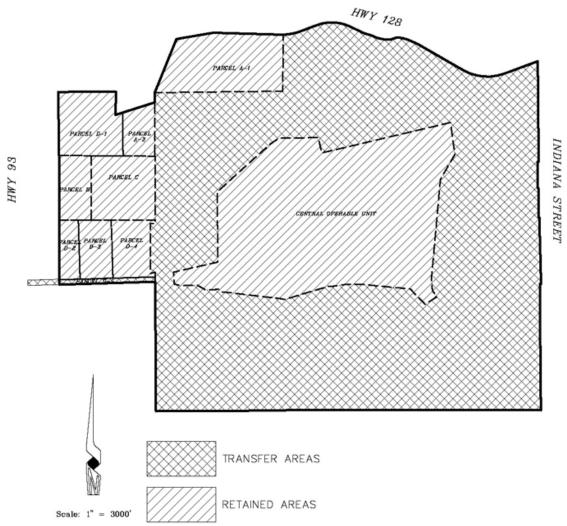
Rocky Flats Surface Water Configuration Environmental Assessment




Background

- Site was Closed September 29, 2006
 - Site is managed by DOE w EPA,& CDPHE oversight under the RFLMA
- Central Operating Unit (COU) is DOE retained land
- Peripheral Operating Unit is USFWS land – Wildlife Refuge









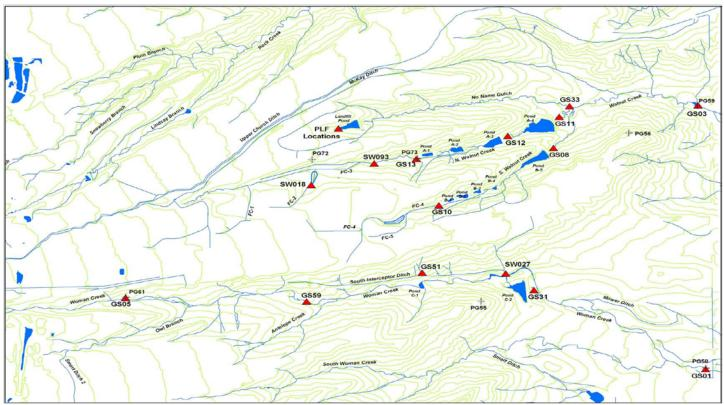
Rocky Flats, aerial view, 1995





Aerial view of Rocky Flats, 2007





Map of ponds and surface water monitoring sites.



Concerns with DOE proposal

- Dam Breaching
 - Ponds are the last line of defense
 - No contingency plan in place
 - Limited post closure water quality period of record
 - Still modifying the remedies & moving dirt
 - Precipitation pattern relatively stable since closure
- Moving Points of Compliance
 - Resets water quality record trending, modeling
 - Broomfield will no longer be able to take duplicate samples
 - Raises questions w the Woman Creek Reservoir Authority Agreement



For more information

- Public is invited to attend the April 5,
 2010 Rocky Flats Stewardship Council
 Meeting Rocky Mountain Metropolitan
 Airport, 11755 Airport Way, Broomfield,
 8:30 a.m.
- http://www.rockyflatssc.org/